CONSTRUCTION OF A CEMETERY AND RELATED INFRASTRUCTURE ON REMAINING EXTENT OF PORTION 136

OF THE FARM ELANDSHOEK 337-JR

GAUT: 002/15 - 16/E0151

Location:

- ❖ Total site area − 8.79ha
- The site is located close to the R515 that links to the N4 to east of Rayton, located on the edge of the urban development
- Easily accessible from Mopanie road
- Close to civic centre









- Graves
- Plaques of remembrance
- Soft landscaping
- ❖ Coverage 1.5%
- **❖** FAR − 0.015



The tranquil cemetery with its lush shade trees and green meadows welcomes the new residents & provide families with secure peace of mind

Like the butterfly effect, transforming from one world to the next. This cemetery will take the families with their deceased relative from the ceremony to their memorial grave of choice.

The park provides a peaceful and dignified sense of place. It is secured and well laid out.







- Multiple burial options
- Safe cremations
- **❖** Ash grave sections
- Chapel hire & ablution facilities
- ❖ Restaurant/Lapa hire
- Flower arrangements
- Undertakers
- Catering all funeral arrangements
- Tranquil seating areas
- Water feature elements & Memorial wall of remembrance
- Passive and active recreation areas of interest











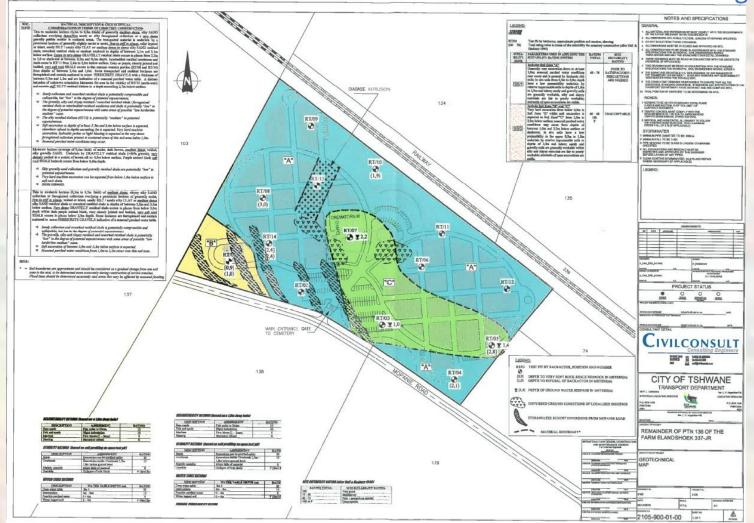






Geo-technical constraints on site

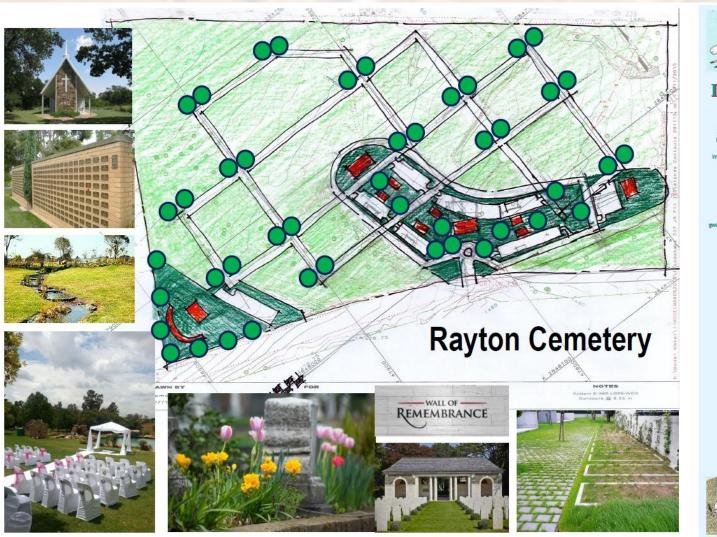
# Area marked in blue are suitable for gravesites



Green & yellow area are suitable for development



Amended plan due to geological constraints





Landscape Architect Environmental Planne

nbrilinx cc 2010/089810/23

P.O. Box 13185 Hatfield 0028

FAX: 086 606 6130 012 344 3582 083 302 2116







- Townplanning approval obtained
- Record of decision from GDARD received 2016.07.07
- Record of Decision from Heritage Council received 2016.05.18
- Service level agreement obtained
- Services approvals
- Traffic impact assessment
- **❖** Sewer
- Water
- Electricity



- Townplanning approval obtained
- The Authorized Official's Committee duly authorized herby approves in terms of the provisions of section 56 of the Town-planning and Townships Ordinance, 1986 read with section 2(2) and the other provisions of the Spatial Planning and Land Use Management Act, 2013 the application for the amendment of the Tshwane Town-planning scheme, 2008 by the rezoning of the remainder of portion 136 of the farm Elandshoek 337-JR from "Agriculture" to "Special" for a cemetery.
- Record of decision from GDARD received 2016.07.07
- **❖** GAUT: 002/15 − 16/E0151
- Granting of Environmental Authorization for the Proposed Rayton Cemetery on the Remaining extent of Portion 136 of the Farm Elandshoek 337-JR, City of Tshwane Metropolitan Municipality



- \*Record of decision from Heritage Council received 2016.05.18
- Considering that no significant archaeological heritage resources occur within the study area, and that the type of project is unlikely to disturb potential paleontological resources, the SAHRA Archaeology, Palaeontology and Meteorites Unit has no objections to this proposed development.

## Services approvals:

- Traffic impact assessment
- Access to the proposed development will be from Mopanie road and the access will be designed and constructed according to the standards and specifications of City of Tshwane



## Services approvals:

#### **Sewer**

A package plant and sewer will be installed in the proposed development and no servitudes will be required

#### **❖** Water

The internal reticulation of the proposed development will connect directly to the borehole, no servitudes are required

#### **Electricity**

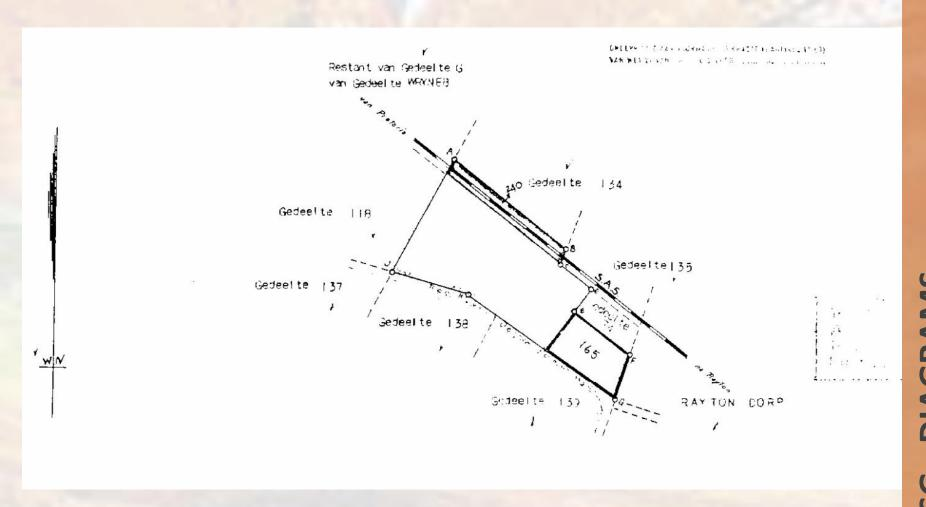
- The proposed development will be supplied with electricity from the City of Tshwane Power supply network.
- The external design will adhere to COT's standards and requirements. The internal network is earmarked for private ownership and operation.



FARM ELANDSHOEK 337-JR. GAUT: 002/15-16/E0151

# t

## ❖SG - Diagram





010